

REPORT FOR DECISION

Agenda Item

MEETING:	PLANNING CONTROL COMMITTEE

DATE: 22ND JANUARY 2008

SUBJECT: TPO 315 – FERNHILL WASTE FACILITY

REPORT FROM: LANDSCAPE PRACTICE

CONTACT OFFICER: C KALUPA – LANDSCAPE ARCHITECT

TYPE OF DECISION: COUNCIL - NON KEY DECISION

FREEDOM OF INFORMATION/ STATUS:

This paper is within the public domain

SUMMARY:

To consider options available regarding:

Bury MBC, Tree Preservation Order 315 Fernhill Waste Facility

OPTIONS AND RECOMMENDED OPTION (with reasons):

Options available are:

Confirm the Order
Not to Confirm the Order
To confirm the Order with modifications

The Landscape Practice at Bury MBC recommends confirming the Order with modifications

IMPLICATIONS -

Corporate Aims/PolicyDo the proposals accord with the Policy
Framework: Framework? Yes ✓ No □

Financial Implications and Risk Considerations	Director of Finance and E-Government to advise re risk management		
Statement by Director of Finance and E-Government:	No		
Equality/Diversity implications	Yes □	No ✓	
Considered by Monitoring Officer:	Yes ✓	Comments	
Are there any legal implications?	Yes ✓	No □	(see paragraph)
Staffing/ICT/Property:	No		
Wards Affected:	Moorside		
Scrutiny Interest:	None		

TRACKING/PROCESS

DIRECTOR:

Chief Executive/ Management Board	Executive Member/ Chair	Ward Members	Partners
Scrutiny Commission	Executive	Committee	Council

1.0 BACKGROUND

On the 27th July 2007 the Council made Metropolitan Borough of Bury, Fernhill Waste Facility Tree Preservation Order 2007 under section 201 of the Town and Country Planning Act. This requires the Order to be confirmed within six months to assure permanence.

The Tree Preservation Order was initiated in response to a pre application enquiry by Wardell Armstrong LLP on behalf of Greater Manchester Waste Limited and Viridor Waste Management.

2.0 ISSUES

During the consultation period 1 letter was received objecting to the Order (figure 1 and 2)

The objections were:

The trees are generally not in good condition
Their amenity value to the neighbourhood is limited
Their classification as individual trees is inappropriate
There are inconsistencies and inaccuracies in the Order

In response, The Landscape Practice would like to make the following points:

Tree condition:

According to the objector's Arboricultural Report, most of the trees in the Tree Preservation Order have a fair or good rating. There are some trees which have been classified as poor and which would not warrant an individual tree entry. The Landscape Practice would recommend that the itemised order based on individual trees (figure 1 and 2) be changed to a group order (figure 3 and 4). Government Guidelines state that the Group category should, in general terms, be used for trees whose overall impact and quality merit protection but not necessarily as individual specimens. Therefore there is justification to protect trees within the group which may be in poor condition but still contribute to the impact of the group as a whole.

Amenity value:

The objector has stated that the amenity value to the neighbourhood is limited. In response, Bury MBC Landscape Practice would like to emphasise that the trees can be seen from a residential area as well as open space land (former allotments) and from the playing fields of a neighbouring school. Furthermore, the trees also screen the current waste transfer activities from a number of residential properties on Victor Avenue which overlook the site. The trees serve an important function with regard to amenity value which would be retained if the proposed waste transfer facility were to expand.

Tree classification:

After careful consideration The Landscape Practice would like to amend the Order from one showing individual trees to a group order in order to reflect the status of the group composition of the trees on site.

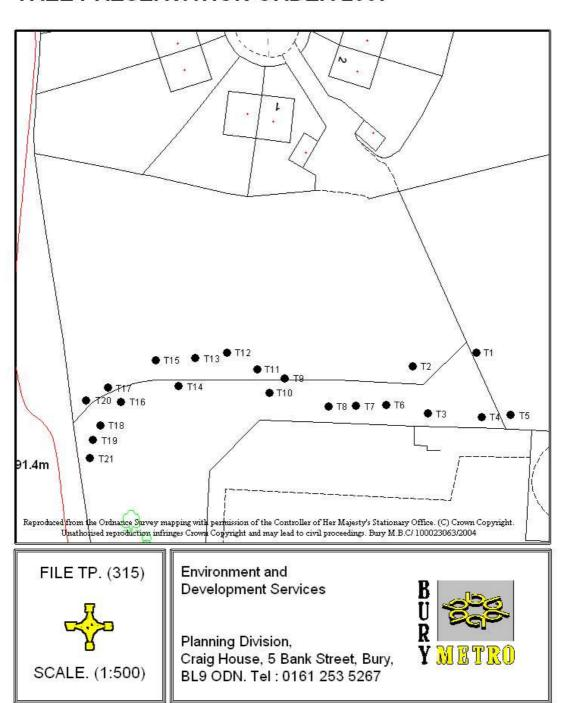
Inconsistencies in the Order:

The Landscape Practice would like to amend the Tree Preservation Order to create a group order. A group order would remove any doubt with regard to inconsistencies and inaccuracies.

Consultation

A consultation period of 6 months forms part of the Tree Preservation Order making process.

METROPOLITAN BOROUGH OF BURY (FERNHILL WASTE MANAGEMENT FACILITY) TREE PRESERVATION ORDER 2007



FIRST SCHEDULE

(page 1 of 1)

TREES SPECIFIED INDIVIDUALLY

(Encircled in black on map)

NO. ON MAP	DESCRIPTION	SITUATION
T1	birch	between facility and Victor Avenue, Bury
T2	rowan	between facility and Victor Avenue, Bury
Т3	ash	between facility and Victor Avenue, Bury
T4	birch	between facility and Victor Avenue, Bury
T5	sycamore	between facility and Victor Avenue, Bury
T6	willow (multi-stem)	between facility and Victor Avenue, Bury
T7	ash	between facility and Victor Avenue, Bury
Т8	sycamore	between facility and Victor Avenue, Bury
Т9	alder	between facility and Victor Avenue, Bury
T10	poplar (multi-stem)	between facility and Victor Avenue, Bury
T11	willow (multi-stem)	between facility and Victor Avenue, Bury
T12	willow (multi-stem)	between facility and Victor Avenue, Bury
T13	hawthorn	between facility and Victor Avenue, Bury
T14	willow	between facility and Victor Avenue, Bury
T15	birch	between facility and Victor Avenue, Bury
T16	poplar	between facility and Victor Avenue, Bury
T17	poplar	between facility and Victor Avenue, Bury
T18	willow	between facility and Victor Avenue, Bury
T19	birch	between facility and Victor Avenue, Bury
T20	hawthorn	between facility and Victor Avenue, Bury
T21	poplar	between facility and Victor Avenue, Bury

TREES SPECIFIED INDIVIDUALLY

(Encircled in black on map)

NO. ON MAP	DESCRIPTION	SITUATION
NONE	NONE	NONE

TREES SPECIFIED BY REFERENCE TO AN AREA

(Within a dotted line on map)

NO. ON MAP	DESCRIPTION	SITUATION
NONE	NONE	NONE

GROUPS OF TREES

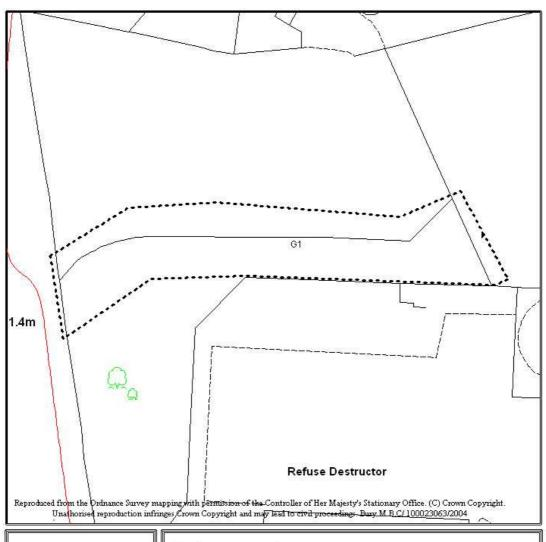
(Within a broken black line on map)

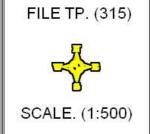
NO. ON MAP	DESCRIPTION	SITUATION
NONE	NONE	NONE

TREE PRESERVATION ORDER (Fernhill Waste Management Facility)

FILE TP (315)

METROPOLITAN BOROUGH OF BURY (FERNHILL WASTE MANAGEMENT FACILITY) TREE PRESERVATION ORDER 2007





Environment and Development Services

Planning Division, Craig House, 5 Bank Street, Bury, BL9 ODN. Tel: 0161 253 5267



FIRST SCHEDULE

(page 1 of 1)

TREES SPECIFIED INDIVIDUALLY

(Encircled in black on map)

NO. ON MAP	DESCRIPTION	SITUATION

TREES SPECIFIED INDIVIDUALLY

(Encircled in black on map)

NO. ON		
MAP	DESCRIPTION	SITUATION
NONE	NONE	NONE

TREES SPECIFIED BY REFERENCE TO AN AREA

(Within a dotted line on map)

NO. ON		
MAP	DESCRIPTION	SITUATION
NONE	NONE	NONE

GROUPS OF TREES

(Within a broken black line on map)

NO. ON MAP	DESCRIPTION	SITUATION
G1	birch, rowan, ash, sycamore, alder, poplar, willow (multi-stem), hawthorn	between facility and Victor Avenue, Bury

TREE PRESERVATION ORDER (Fernhill Waste Management Facility)

FILE TP (315)

CONCLUSION

The Tree Preservation Order was initiated in response to a legitimate concern for the future of the trees. After considering the objection, the Landscape Practice was of the opinion that the Order should be changed in order to reflect the group composition of the trees on site. On this basis the Landscape Practice recommends that Tree Preservation Order 315 be confirmed with modifications (as shown in figures 3 and 4).

List of Background Papers:-

1 letter objecting to the Tree Preservation Order (*available on request*)
Tree Preservation Order 315: Fernhill Waste Facility (*ref. TP313*)
Petition from local residents against the original Pre Application proposals for the Fernhill Waste Transfer site

Contact Details:-

The Landscape Practice
Environment & Development Services
Craig House
Bank Street
Bury
BL9 0DA